

University of Tsukuba Graduate School of Life and Environmental Sciences Division for Spatial Information Science (SIS)

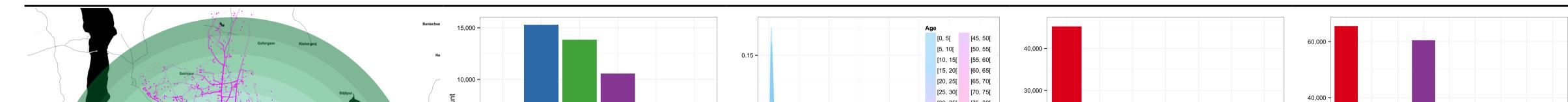
Mobility and Urban Structure: A Case Study of Four Asian Capital Cities

Konstantin GREGER, Yuji MURAYAMA

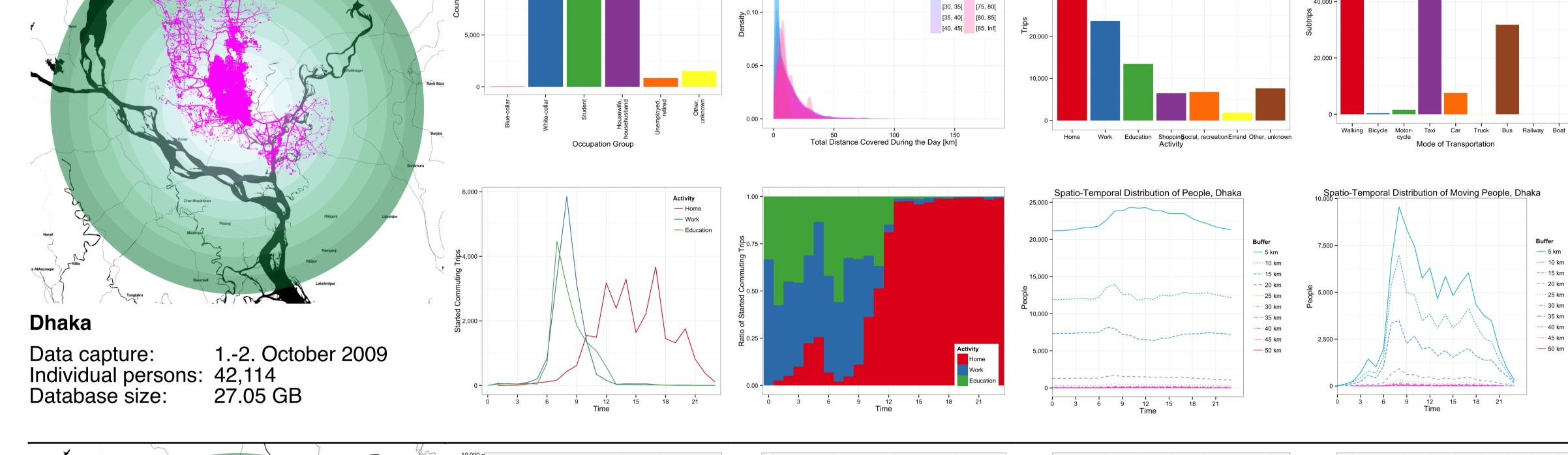
http://www.konstantingreger.net greger@geoenv.tsukuba.ac.jp


This study uses four movement data sets, provided by the Center for Spatial Information Science (CSIS) at the University of Tokyo. The data sets contain information about the movements of sample populations. These include the origin and destination of all trips, both regarding time and location, as well as the purpose of the trip and the modes of transportation per subtrip. In addition, the data sets also contain several socio-demographic attributes about the individuals, such as sex, age, and occupation.

Each data set in itself poses an immeasurable depth of information about the individual movements, the resulting mobility patterns, and their connection to the urban spatial structure of the city they occurred in. The comparison over all four these data sets promises to reveal even more interesting insights into the commonalities and differences among these four asian capital cities.



At under 50,000 sample individuals the Dhaka data set is the smallest of the four. The distribution of occupations is very unbalanced with only 31 blue-collar workers and ca. 2% unemployed and retired. In contrast, white-collar workers, students, and housewives and househusbands form the majority at 36%, 33%, and 25%, respectively.





The data set from Hanoi contains data of ca. 60,000 people. The group of unemployed and retired is the most strongly represented in the sample at 28%, closely followed by white-collar workers at 27%. Students and blue-collar workers are also represented well in the sample at 21% and 15%, respectively.

The **Jakarta** data set is the largest in this study at almost 300,000 people. More than half of the people did not disclose their occupation. The remaining population consists of twice as many white-collar workers than blue-collar workers, only 3% students and no housewives and househusbands.

The data set for Manila, at ca. 200,000 people the second biggest, shows a strong presence of students (32%), followed by white-collar workers (28%), housewives and househus-bands (16%) -and blue-collar workers (10%).

An analysis of the average total distance traveled over the 24-hour sampling period showed that younger people in Dhaka cover a rather short distance, often under 10 km, while a significant number of elderly people travel distances of 30 km or more per day. Almost half of these trips (43%) are homeward trips. At 26% trips to the working place are the most common, followed by trips to education institutions at 13%. In Hanoi and **Jakarta** the distributions of total trip distance shows a similar overall distribution, but no differences between the age groups. The data for Manila show a large number of very short trips.

The cities also show differences in the average commuting times. When separated for men and women as well as the morning and the evening

Mean

19 min

20 min

20 min

21 min

19 min

20 min.

31 min

38 min

33 min

40 min

29 min

36 min.

Mean

Mean

Mean

duration subtrips

1.0

1.0

1.0

1.0

1.0

1.8

1.8

1.8

duration subtrips

signs of a shift system, both for work and education, albeit more pronounced in Hanoi, and mostly for students in Manila. All three have significant numbers of people returning home just before noon, only to be followed by a second wave of work- and education-bound trips a few

Finally we analyzed the spatial distribution of people over the course of the day in respect to their distance from the city center. For this purpose we created concentric ring buffers in 5 km distances and counted the absolute numbers of distinct people in each ring at each hour. Again the two-shift systems in Hanoi and Jakarta stand out with peaks of the numbers of people in the innermost buffers, while the data for Dhaka show only one pronounced commuting peak in the morning and another less pro-nounced peak in the evening, and also a large number of people in the city center over the

https://github.com/kogreger/capital-cities Follow this project on GitHub: